
Primary CPD and Resources



Geographical Society with IBG Advancing geography

and geographical learning

Upcoming events

- Geography and History together stronger, but separate...?, 19 March, 2pm – 5pm, online, £70/£80
- Teaching about climate change in primary schools,
 10 May, 4.30pm 6.30pm, £35/£45


Find out more and book at www.rgs.org/teachercpd



Future events

- Fieldwork
- Curriculum support
- Subject knowledge
- Ofsted

Find out more and book at www.rgs.org/teachercpd



Resources



Climate change and the Russian Arctic

Activities focused on Climate change and the Russian Arctic developed with University of Birmingham and WWF

CASE STUDY, ARTICLE, POSTER. THE CARBON AND WATER CYCLES. CLIMATE AND CHANGE, ENVIRONMENTAL INTERACTIONS AND MANAGEMENT



Synergies between **Core Maths and** geography: a discussion with MEI, a consultant and the Society

The growing importance of mathematics within geography and how a greater awareness of mathematics is a good thing

KEY STAGE THREE, KEY STAGE FOUR, KEY STAGE FIVE, PODCAST



TeachMeet 3 November 2020 speaker presentations

Speaker presentations from our online secondary geography TeachMeet

KEY STAGE THREE, KEY STAGE FOUR, KEY STAGE FIVE. CPD



A conversation with Francisca Rockey and Louis Smith Lassey from Black



Geoheritage, cultural heritage, and dark heritage

Jazmin Scarlett defines



The dark geocultural heritage of La Soufrière with **Jazmin Scarlett**

FIND A RESOURCE

Keyword Search

Enter keyword or phrase...

Date Range From: 🖹

To: 営

Filter by Day Filter by Week Filter by Month

Key Themes

Changing places (61) Migrants on the margins (4) Environmental interactions and management (162) Global perspectives, geopolitics and development (155) Hazards and risk (80) Landscape systems (125) Natural resources and energy (77) The carbon and water cycles, climate and change (115) Urbanisation, migration and society

Extreme weather (3)

Educational stage

Key Stage One (33) Key Stage Two (112) Key Stage Three (247) Key Stage Four (445) Key Stage Five (482)

Event type

School members lectures (1)

Resource type School Member lecture (17) Animation (26) Article (189) Careers (28) Case study (182) CPD (46)

Royal Geographical Society

with IBG

Resources - modules

Resource modules for KS1 and KS2

- United Kingdom
- Rivers
- Map skills
- Australia
- Brazil
- Global Trade
- Mountains, volcanoes and earthquakes
- The Mediterranean
- The USA
- Hong Kong
- Shackleton's Antarctica

KS2 archives modules

- Mount Everest
- Antarctica
- Kenya
- China
- India

You might also find some KS3 modules useful and adaptable

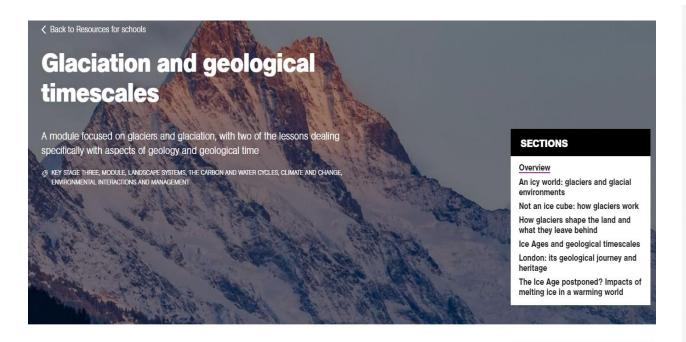


Resources - modules

Weblinks

Downloads

About the author



The aim of this module is to provide a foundation for understanding glaciation and geological timescales that satisfies the Key Stage 3 requirements while also preparing students for further study of these topics if they choose to continue with geography beyond Key Stage 3. The majority of the module is focused on glaciers and glaciation, but two of the lessons deal specifically with aspects of geology and geological time. Throughout the module, students should be encouraged to make links between the two topics wherever possible. From a teaching point of view, glaciation and geological time make a good pairing given the relatively long timescales over which glacial processes operate, especially when viewed in relation to Ice Age changes; and students should find study of the two topics mutually reinforcing.

An icy World: Glaciers and glacial environments

The first lesson begins with a look at what is meant by the 'cryosphere' – a term which students may not have encountered before, but which is important for understanding cold environments in general. Important distinctions are drawn, for example between sea ice and ice shelves

Downloads

Glaciation Module Plan (.doc)

Glaciation Module Overview (.doc)

Glaciation Fact Sheet (.doc)

Glaciation Module Assessment (.doc)

Glaciation Lesson 1 Lesson Plan (.doc)

Glaciation Lesson 1 Antarctic Outline Map (Jpg)

discussion respon 1 summers detune unit (454)

Glaciation Lesson 1 Arctic Outline Map (.ipg)

Glaciation Lesson 1 Climate Data (xds)

Glaciation Lesson 1 Glacier Sorting Task (.doc)

Glaciation Lesson 1 Polar Geography Task Sheet (.doc)

Glaciation Lesson 1 Types of Ice (.ppt)

Glaciation Lesson 2 Lesson Plan (.doc)

Glaciation Lesson 2 Flow Data Task (.xls)

Glaciation Lesson 2 Glacier Image Annotation (.doc)

Glaciation Lesson 2 Glacier System Definitions (.doc)

Glaciation Lesson 3 Lesson Plan (.doc)

Glaciation Lesson 3 Glacier Landscape Definitions (.doc)

Glaciation Lesson 3 Landscape Image Interpretations (.ppt)

Glaciation Lesson 3 OS Map Task (.doc)

Glaciation Lesson 4 Lesson Plan (.doc)

Glaciation Lesson 4 Geological Time Task (.doc)

Glaciation Lesson 4 Ice Age Evidence (.ppt)

Glaciation Lesson 4 Ice Age Intro (.ppt)

Glaciation Lesson 4 loe Age Timescale (.ppt)

Glaciation Lesson 4 Post-glacial Task (.doc)

Glaciation Lesson 5 Lesson Plan (.doc)

Glaciation Lesson 5 Fossil Evidence (.ppt)

Glaciation Lesson 5 London Geology Overview (ppt)

Glaciation Lesson 5 London Geology Task (.doc)

Glaciation Lesson 6 Lesson Plan (.doc)

Glaciation Lesson 6 Cryosphere Changes (.ppt)

Glaciation Lesson 6 Human Impacts Task (.doc)

DOWNLOAD ALL

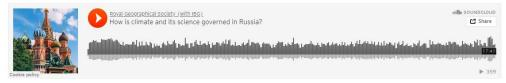
Royal Geographical Society

with IBG

Resources - podcasts



In this podcast we meet with Dr Jon Oldfield, from the University of Birmingham, to discuss geopolitics, the role of Russia as an influential climate actor, and the potential consequences of climate change on this vast and environmentally dynamic country. We'll be finding out more about his latest research project into Soviet climate science and its intellectual legacies.



Australian wildfires, Covid-19, Carbon cycle, ocean governance, gender, migrant crisis, hazards, water security, geopolitics, globalisation, gentrification

Royal Geographical Society

with IBG

Resources - animations





This resource is supported by the Global Learning Programme.

FIND OUT MORE

Risk, India, Migration, Development, Ecotourism, MDGs, Earthquakes, volcanoes and mountains, Russia, conflict, Africa, Brazil



Resources - animations



Subject Knowledge Animation – Key Stage Two Geography

Royal Geographical Society with IBG

Resources - posters



Geographies of conflict poster

Ø KEY STAGE TWO, KEY STAGE THREE, KEY STAGE FOUR, KEY STAGE FIVE, GLOBAL PERSPECTIVES, GEOPOLITICS AND DEVELOPMENT, URBANISATION, MIGRATION AND SOCIETY GLOBAL LEARNING PROGRAMME



Online lectures for **School Members** poster

Find out more about the online lectures offered through our School Membership package



How is climate changing? Poster

KEY STAGE ONE, KEY STAGE TWO, KEY STAGE THREE. KEY STAGE FOUR. KEY STAGE FIVE, POSTER, THE CARBON AND WATER CYCLES, CLIMATE AND CHANGE, ENVIRONMENTAL INTERACTIONS AND MANAGEMENT



Sustainable cities infographic

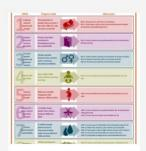
KEY STAGE TWO, KEY STAGE THREE, KEY STAGE FOUR, KEY STAGE FIVE. ENVIRONMENTAL INTERACTIONS AND MANAGEMENT, URBANISATION, MIGRATION AND SOCIETY GLOBAL LEARNING PROGRAMME



The Sustainable **Development Goals** infographic

KEY STAGE TWO, KEY STAGE THREE, KEY STAGE FOUR, KEY STAGE FIVE, GLOBAL PERSPECTIVES, GEOPOLITICS AND DEVELOPMENT.

ENVIRONMENTAL INTERACTIONS AND




The Millennium **Development Goals** and the post-2015 agenda infographic

KEY STAGE TWO, KEY STAGE THREE, KEY STAGE FOUR, KEY STAGE FIVE. GLOBAL PERSPECTIVES, GEOPOLITICS AND DEVELOPMENT,



How are cities changing? Poster

KEY STAGE FOUR, KEY STAGE FIVE, POSTER, MIGRANTS ON THE MARGINS



Internally displaced people - poster

KEY STAGE TWO, KEY STAGE THREE. KEY STAGE FOUR, KEY STAGE FIVE, POSTER, MIGRANTS ON THE MARGINS



Coastal landscapes poster

REY STAGE ONE, KEY STAGE TWO. KEY STAGE THREE, KEY STAGE FOUR, POSTER, LANDSCAPE SYSTEMS. THE CARBON AND WATER CYCLES. CLIMATE AND CHANGE. ENVIRONMENTAL INTERACTIONS AND MANAGEMENT



Weddell Sea poster

KEY STAGE ONE, KEY STAGE TWO, KEY STAGE THREE, KEY STAGE FOUR, KEY STAGE FIVE, POSTER, LANDSCAPE SYSTEMS, THE CARRON AND WATER CYCLES CLIMATE AND CHANGE ENVIDONMENTAL INTERACTIONS AND MANAGEMENT

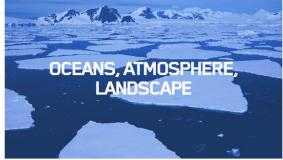
Royal Geographical Society

with IBG

Resources – Polar Regions

www.discoveringantarctica.org.uk www.discoveringthearctic.org.uk

















Fieldwork support

- Health and safety
- Resources for key locations
- Planning fieldwork
- Local and school ground fieldwork
- Techniques
- Ideas and support



Royal Geographical Society

with IBG

Contact details

education@rgs.org www.rgs.org/teachercpd www.rgs.org/resources www.rgs.org/schools @RGS IBGSchools

> Royal Geographical Society with IBG